

TURKEY CREEK RANCH

500 FM 1953, Groesbeck, TX 54 Acres | \$349,000



Copyright 2023 Grand Land Realty, LLC
The material contained in this document is based in part upon information furnished to Grand Land Realty, LLC. by sources deemed to be reliable. The information is believed to be accurate in all material respects, but no representation or warranty, expressed, or implied, as to list accuracy or completeness is made by any party. Recipients should conduct their own investigation and analysis of the information described herein.



Dustin Preston
Realtor®- Land Specialist
dpreston@grandland.com
(281) 787-5401

PROPERTY DESCRIPTION

The Turkey Creek Ranch is a 54-acre recreational tract that offers complete privacy. You'll find 85% of the property covered in dense woods that serves as a perfect habitat for the wildlife in this area. The current owners have used this land for hunting and weekend retreats. Turkey Creek runs through the property from north to south, providing a good water source for wildlife. This would make a great weekend retreat being that it's only 3.5 miles from beautiful Lake Limestone.


Turkey Creek Ranch offers 54 acres of raw land with private road access to FM 1953. Turkey Creek flows through the property, providing plenty of water for wildlife and cattle. You'll find numerous tree species throughout the dense woods, including Water Oak, Post Oak, Sugar Hackberry, Blackjack Oak, and many more. The Senderos throughout the property are mostly comprised of Bahia grass.

The property has 4-strand barbwire fencing on two sides of the perimeter and barbwire fencing around an old production pad in the middle of the property. The production pad is still in use as a pressure station. A capped water well is situated on the outskirts of the same production pad. Electric is available on the eastern boundary of the property.

The material contained in this document is based in part upon information furnished to Grand Land Realty, LLC. by sources deemed to be reliable. The information is believed to be accurate in all material respects, but no representation or warranty, expressed, or implied, as to list accuracy or completeness is made by any party. Recipients should conduct their own investigation and analysis of the information described herein.



Dustin Preston
Realtor®- Land Specialist
dpreston@grandland.com
(281) 787-5401





SCAN HERE TO SEE MORE OF TURKEY CREEK RANCH

LOCATION

Limestone County

41 Miles to Waco, 41 miles to Corsicana, 78 miles to Bryan/ College Station, 115 miles to Tyler, 156 miles to Houston airport.

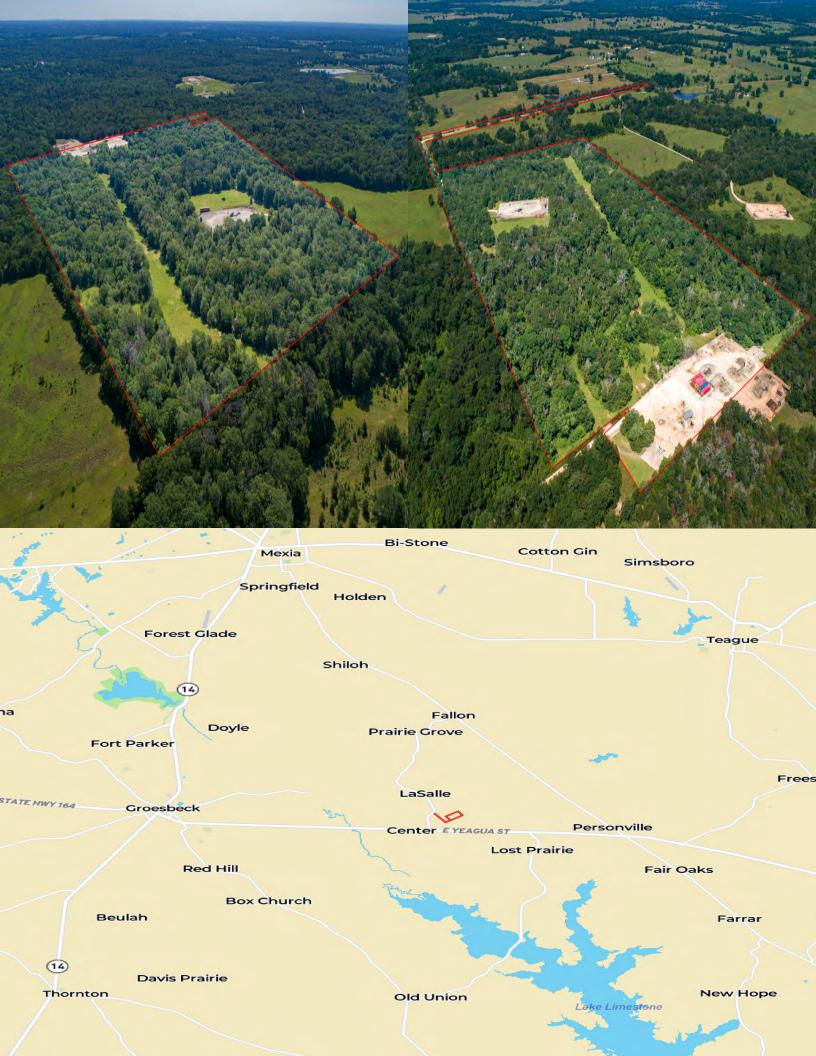
DIRECTIONS

From Groesbeck travel east on TX-164, in 7.2 miles turn left onto FM 1953. Property will be on your right in 0.2 miles.

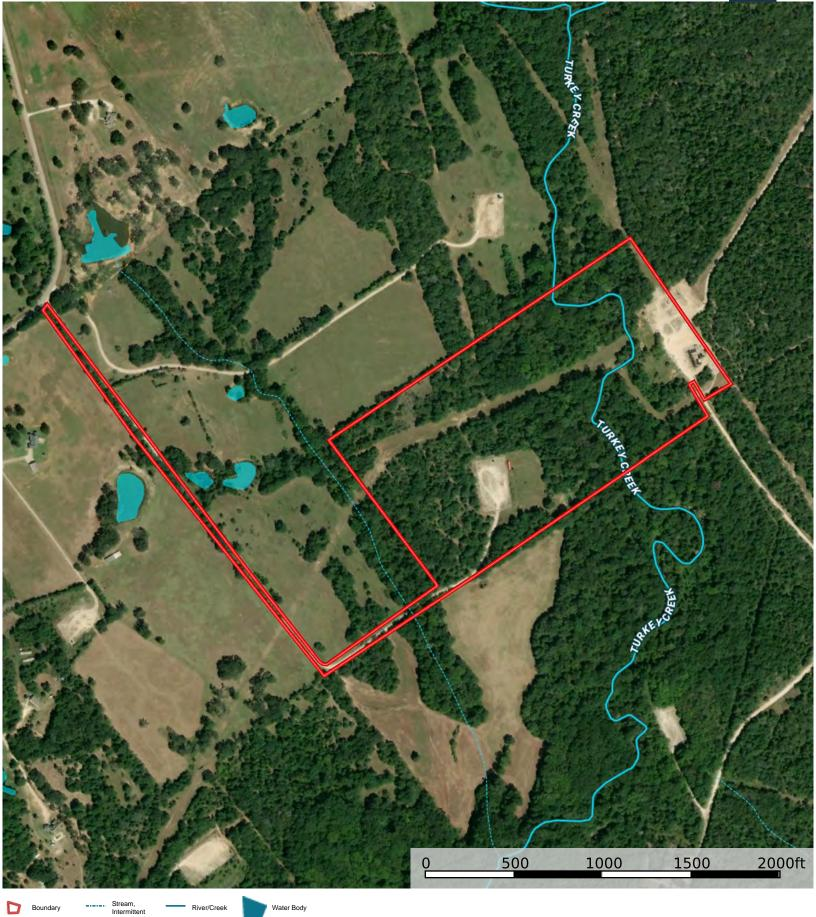
The material contained in this document is based in part upon information furnished to Grand Land Realty, LLC. by sources deemed to be reliable. The information is believed to be accurate in all material respects, but no representation or warranty, expressed, or implied, as to list accuracy or completeness is made by any party. Recipients should conduct their own investigation and analysis of the information described herein.



Dustin Preston
Realtor®- Land Specialist
dpreston@grandland.com
(281) 787-5401











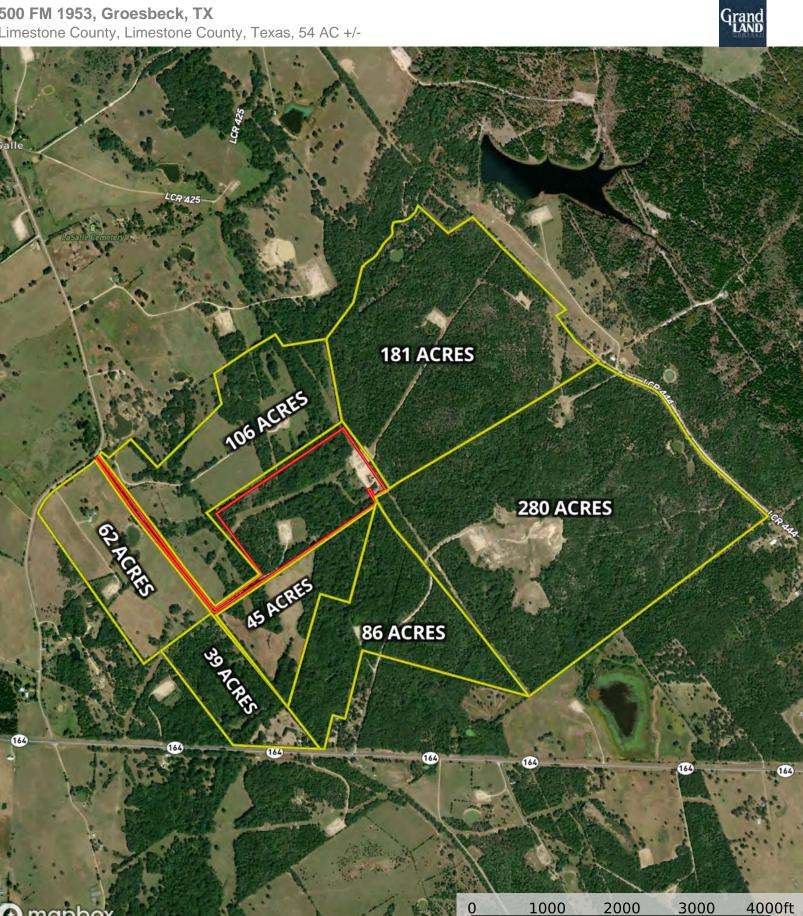






500 FM 1953, Groesbeck, TX Limestone County, Limestone County, Texas, 54 AC +/renuacana FM Datura 14) **Echols** Bi-Stone Cotton Gin Mexia Simsboro Springfield Holden **Forest Glade** Teague 179 Shiloh Thelma Fallon Doyle **Prairie Grove** Horn Hill Fort Parker Luna Freestone Lavender LaSalle STATE HWY 164 Groesbeck Personville Center EYEAGUAST **Lost Prairie** FM 80 **Red Hill** Fair Oaks Donie **Big Hill Box Church** Beulah Farrar FM 147 **Pleasant Grove** (14) **Davis Prairie** 1op Thornton New Hope **Old Union** Coit Oletha FM 339 Seale 10000 20000 3000040000ft Kosse Kosse Mine

Boundary



Boundary

Boundary 1